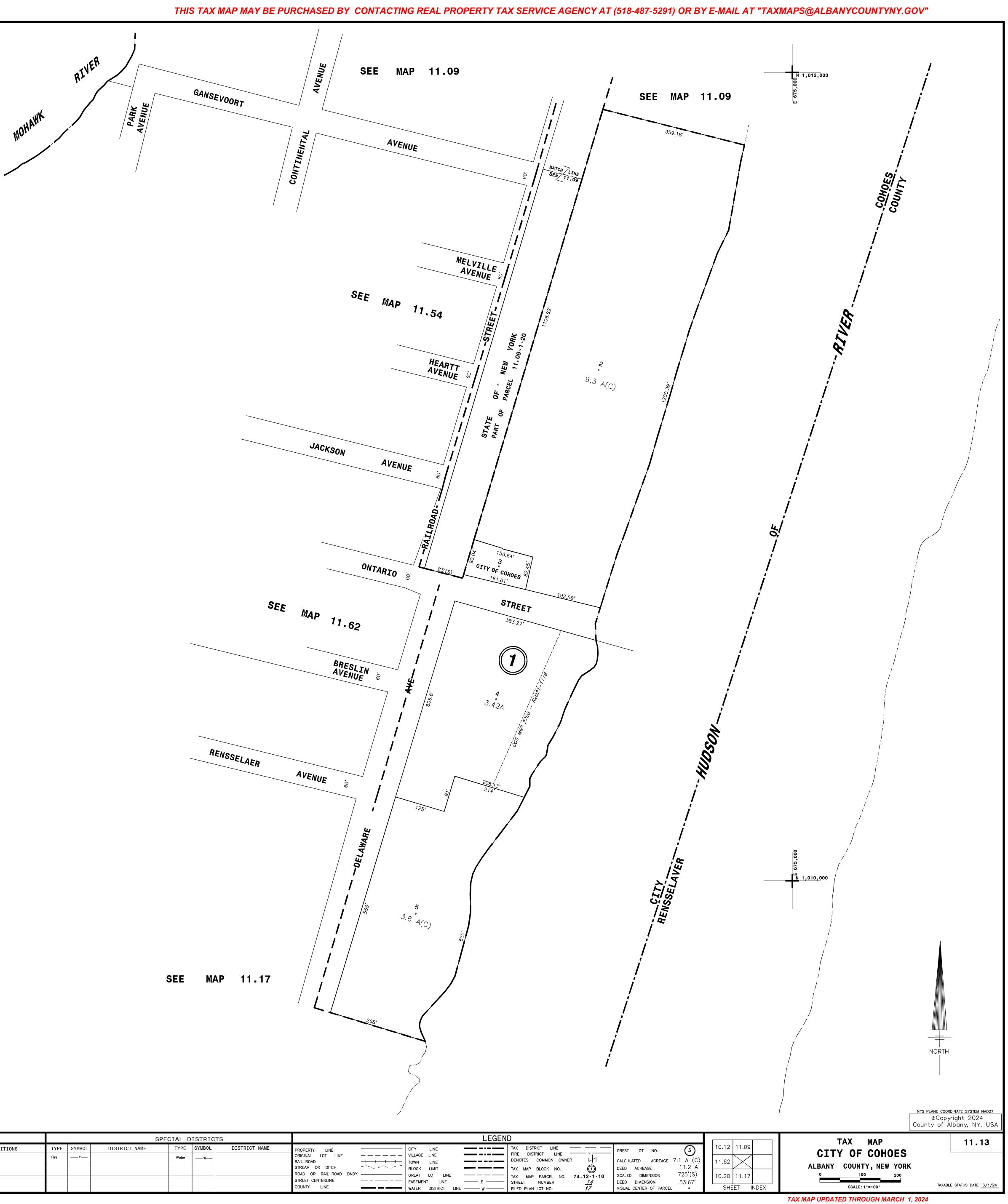
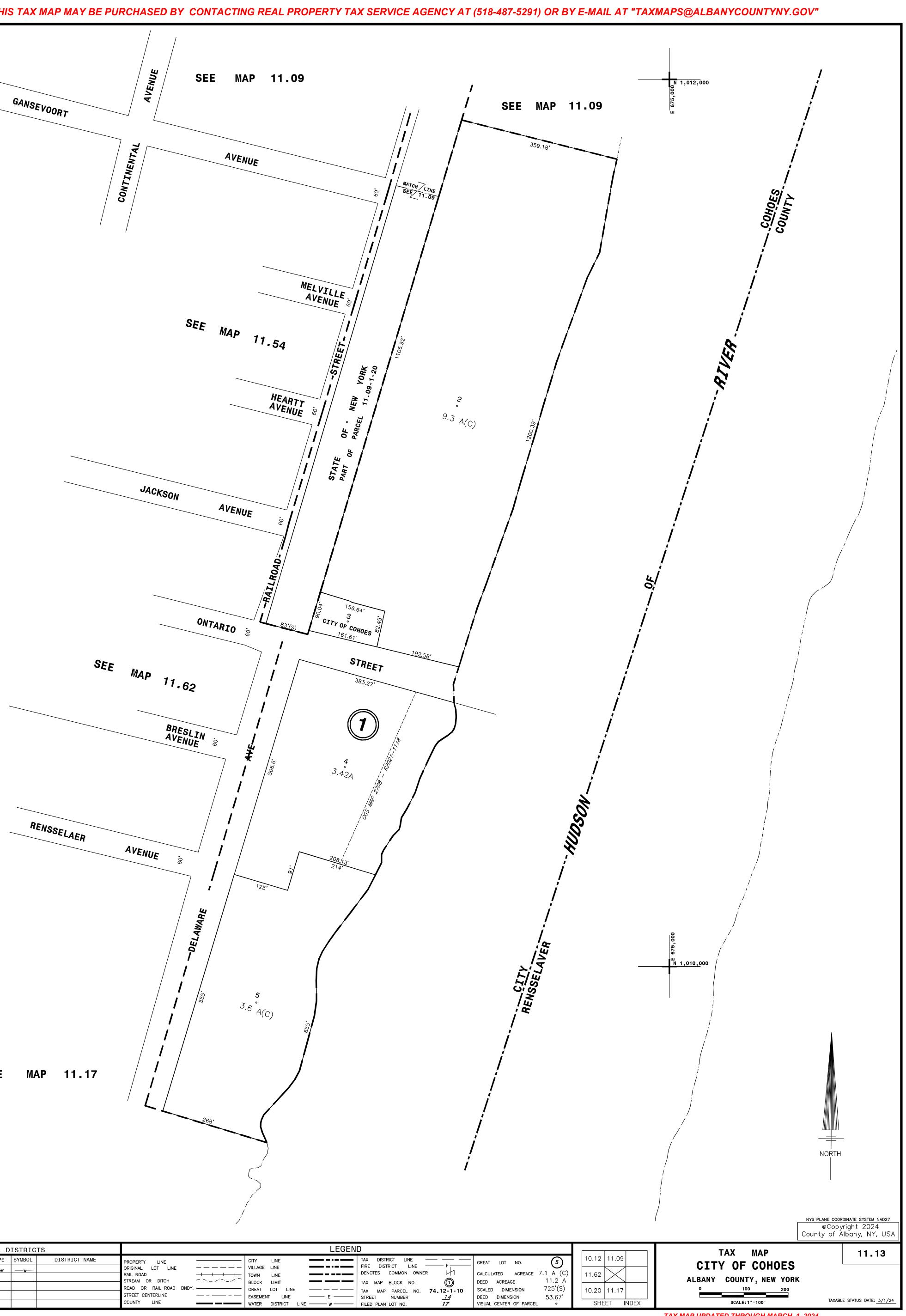


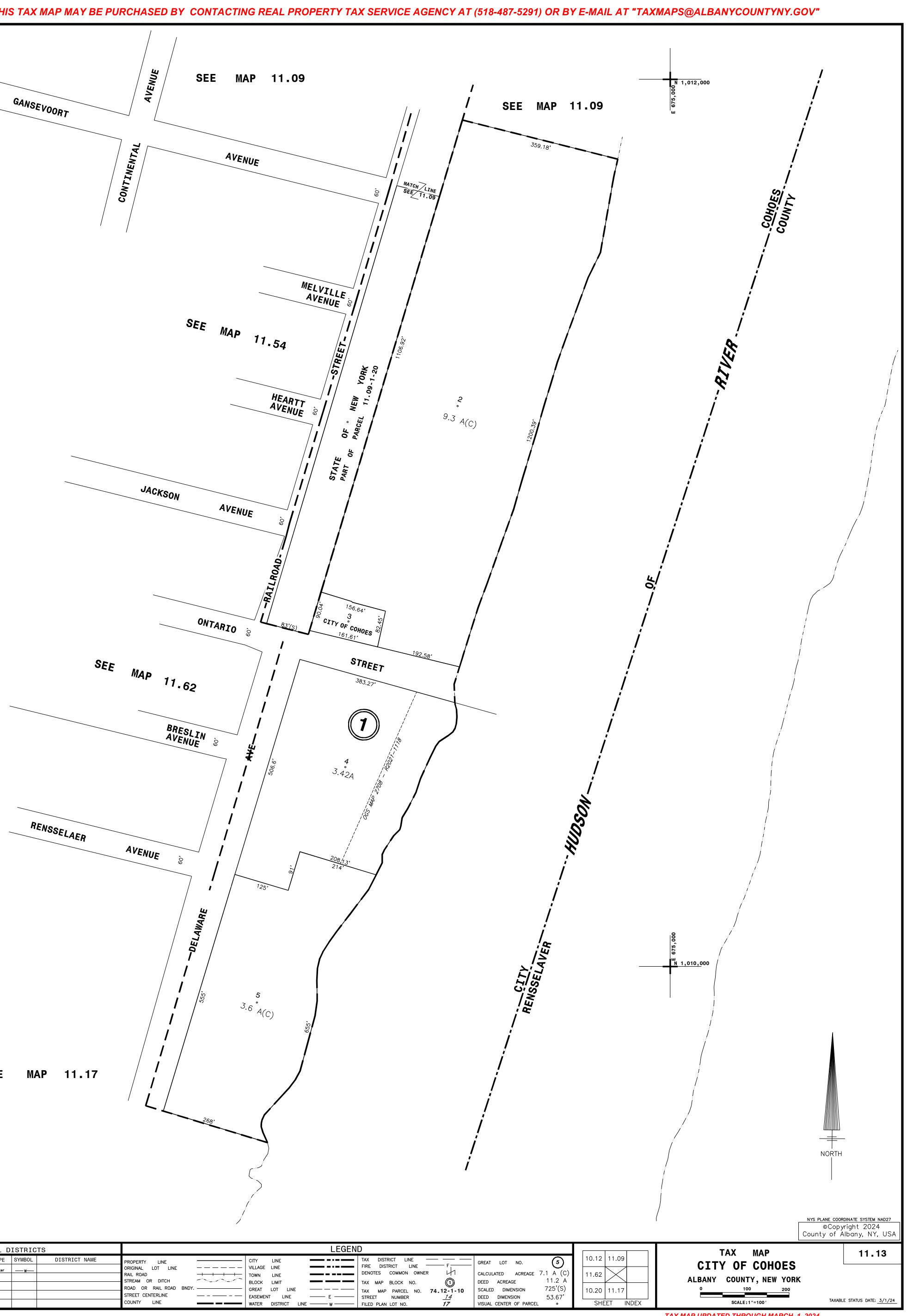
THIS MAP PREPARED FOR ASSESSMENT PURPOSES ONLY AND NOT TO BE USED FOR THE CONVEYANCE OF PROPERTY

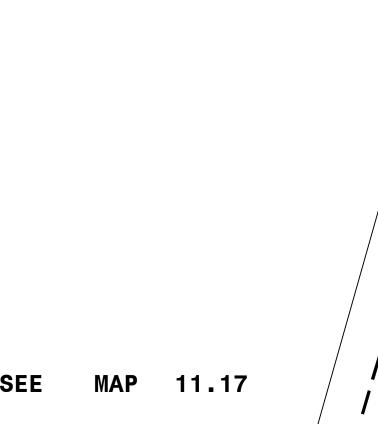
| PREPARED BY                            | DIGITAL CONVERSION BY:                  |        |     | RI   |
|--|---|--------|-----|--|
| SMITH & MAHONEY, ENGINEERS & SURVEYORS | THE SANBORN MAP COMPANY INC.            | DATE   | BY  | CHANGES OR ADDITIC                                   |
| ALBANY, NEW YORK                       |   | 3-1-13 | JKD | DELETED 11.17-3-1 PER LIBER 3044-150<br>DELAWARE AVE |
| PREPARED FOR                           | w ( ) ( ) ( ) ( ) ( ) ( ) ( ) ( ) ( ) ( |        |     |  |
| REAL PROPERTY TAX SERVICE AGENCY       |   |        |     |  |
| ALBANY COUNTY, NEW YORK                | PELHAM, NEW YORK                        |        |     |  |
|  |   |        |     |  |

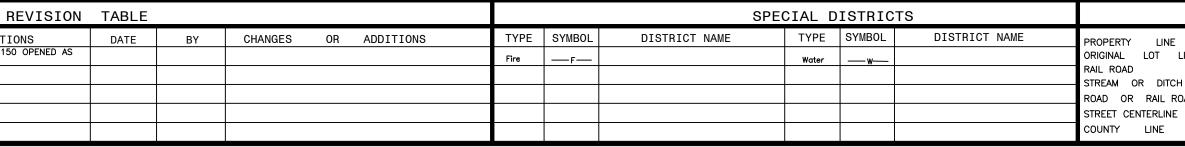












| Image: NE         Image: City         Line           NE         Image: City         Line           VILLAGE         Line | FIRE DISTRICT LINE F   | GREAT LOT NO. (5)<br>CALCULATED ACREAGE 7.1 A (C)                              | 11.03                      | CITY     |
|---|--|--|----------------------------|----------|
| AD BNDY.  | TAX MAP BLOCK NO.  | DEED ACREAGE 11.2 A  | 11.02                      | ALBANY C |
| AD BNDY GREAT LOT LINE EASEMENT LINE E<br>EASEMENT LINE E<br>WATER DISTRICT LINE W                                      | TAX         MAP         PARCEL         NO. <b>74.12-1-10</b> | SCALED DIMENSION 725'(S)<br>DEED DIMENSION 53.67'<br>VISUAL CENTER OF PARCEL • | 10.20 11.17<br>SHEET INDEX |          |
| WATER DISTRICT EINE W   | TILLED FLAN LOT NO. 77                                       | VISIONE DEITHER OF TARGEE  | ONEET INDEX                |          |