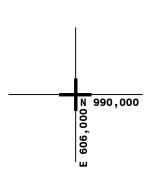


N 988,000

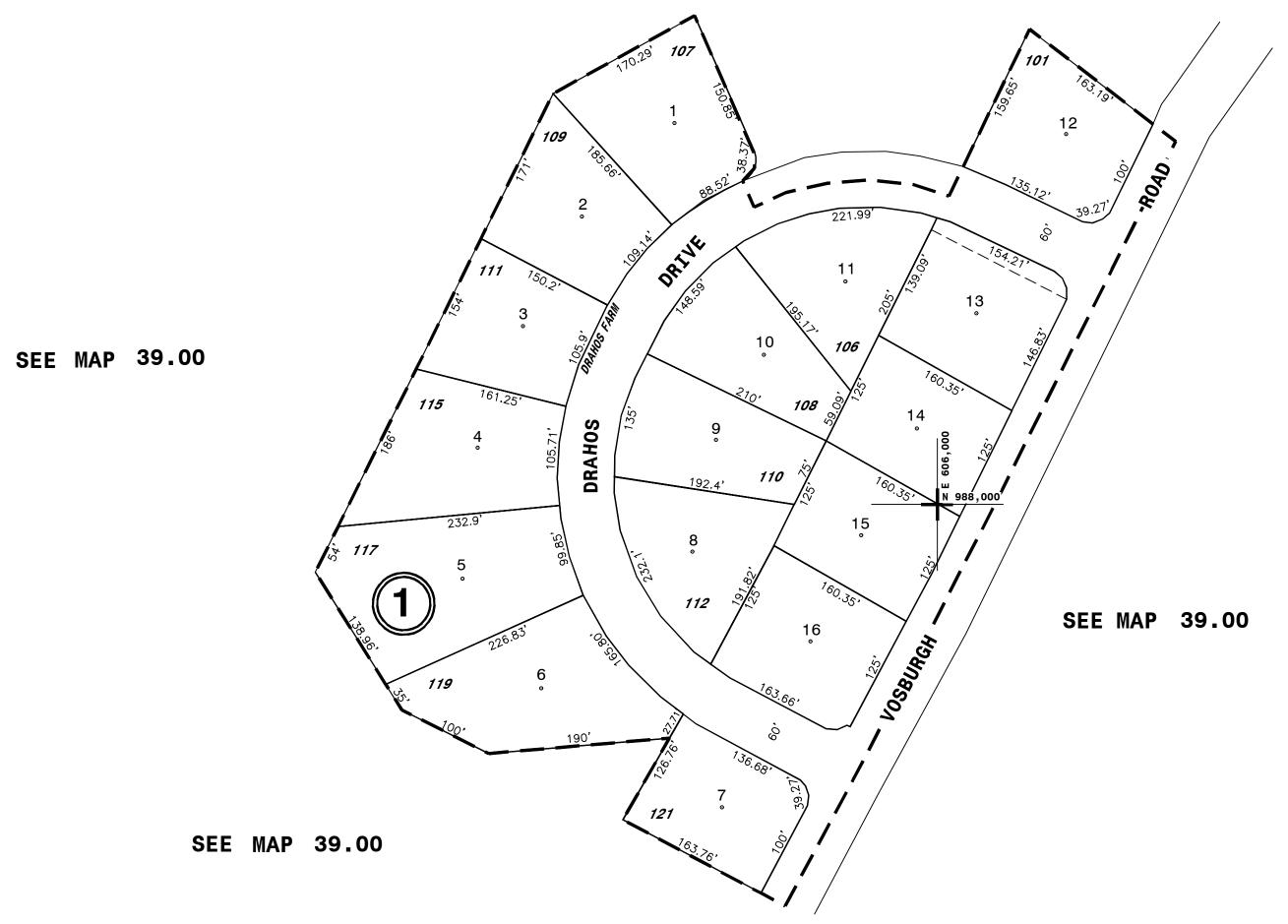
 \square

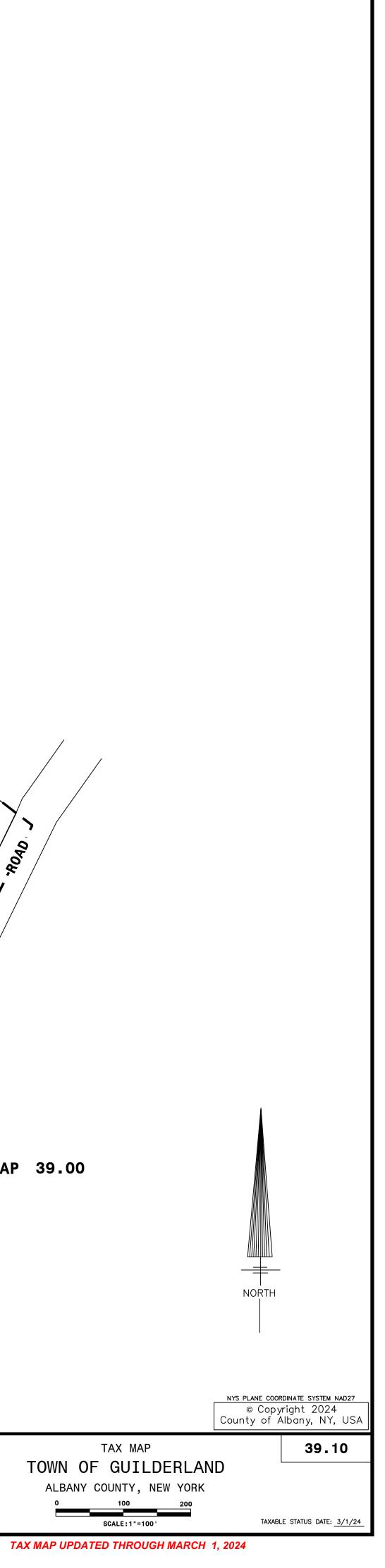
N 990,000

PREPARED BY	DIGITAL CONVERSION BY:	REVISION TABLE			SPECIAL DISTRICTS			LEGEND						TAX N	
SMITH & MAHONEY, ENGINEERS & SURVEYORS	THE SANBORN MAP COMPANY INC.	DATE BY	CHANGES OR ADDITIONS	DATE BY CHANGES OR ADDITIONS	TYPE SYMBOL	DISTRICT NAME	TYPE SYMBOL D	ISTRICT NAME	PROPERTY LINE	CITY LINE		DISTRICT LINE	GREAT LOT NO. (5)	39.00 39.06 39.07	TOWN OF GU
ALBANY, NEW YORK		11-25-92 RAM	CREATED THIS MAP PER SUB. MAP 9563		Fire Free FD	502 Guilderland Fire Dist.	Water W— WD 503	- Westmere Water Ext. No.	ORIGINAL LOT LINE	— — — — — — VILLAGE LINE —+ —+ —+ — TOWN LINE		OTES COMMON OWNER	CALCULATED ACREAGE 7.1 A (C) 39.00 39.11	
PREPARED FOR	W Contraction of the second seco	10–13–05 JKD	MERGED1-18 WITH 1-13 PER MRF &		School SCH— Guile	derland Central No.2 — 013002	2 Sewer S- SW 503	- Guilderland Sewer Zone C	STREAM OR DITCH	BLOCK LIM		MAP BLOCK NO.	DEED ACREAGE 11.2 A	33.00	ALBANY COUNTY
REAL PROPERTY TAX SERVICE AGENCY									ROAD OR RAIL ROAD	BNDY GREAT LOT	LINE TAX	MAP PARCEL NO. 74.12-1-10	SCALED DIMENSION 725'(S)	39.00 39.00 39.15	0 100
ALBANY COUNTY, NEW YORK	PELHAM, NEW YORK								STREET CENTERLINE	EASEMENT		EET NUMBER <u>14</u> D PLAN LOT NO. 17	DEED DIMENSION 53.67'	SHEET INDEX	SCALE:1
										WAIER DIST		D PLAN LOT NO. 17	VISUAL CENTER OF PARCEL	SHEET INDEX	



SEE MAP 39.00





Г